

### DC GIS Steering Committee Meeting December 7, 2006

Barney Krucoff GIS Director Office of The Chief Technology Officer Barney.Krucoff@dc.gov 202-727-9307



### Agenda

- Introductions Barney Krucoff
- DC GIS News Barney Krucoff
- DC GIS Goals for FY2007 Barney Krucoff
- New 3D Data Tim Abdella
- System Report Zhen Lo
  - IntraDB cut-off
  - Making a connection to the new DC GIS Central database
- Data Report Mario Field
- Training Report Tim Abdella
- The Urban Institute Neighborhood Info DC Peter Tatian



### News Items

- ArcGIS 9.2 Released
- New Web Applications
  - MPD <u>http://crimemap.dc.gov</u>
  - DPW <u>http://leaf.dcgis.dc.gov/</u>
- Working with DDOT on City Wide Vending Initiative
- Status
  - Backend server consolidation
  - Vector Property Map
  - CapStat/DCstat data sharing with GIS
  - NPS Freedom of Information Act Request
- NSGIC Update
  - Change in DC Membership Status
- Business data procurement





The DC GIS Logo will be located above the pocket, shirts will be white with red logo.

Cost is estimated to be around \$20.00 per shirt! Turn around time is about 3 weeks once we place the order.

Please Contact Cheryl Harris at cheryl.harris @dc.gov to place your order!

**SP30** 

#### Port & Company® - Long Sleeve Value Oxford. SP30

Designer Notes: A tradition passed down from parent to child - there is simply no denying the impeccable classic style of a quality Oxford. And you can get this unbeatable classic style at an incredible value.

<u>Fabric/Style:</u> 4.3-ounce, 60/40 cotton/poly; back pleat, tuck-in tails, pearlized buttons. Features a traditional button-down collar and single patch pocket. Features button-through sleeve plackets and adjustable cuffs.

Adult sizes: XS-4XL



### DC GIS FY 2007 Goals

- Organizational & Institutional
- Development Team
- Systems Team
- Data Team
- Customer Service & Training Team



## **Organizational & Institutional**

- DC GIS becomes one of tools the new administration uses to manage the city
- Garner support and budget to resume major data collection in FY 2008, and pay for GIS operations with operating funds.



## **Development Team**

- Launch DC Atlas All-In-One
- Launch additional DC GIS Tools
  - New Pictometry Tool Bar
  - Buffer tool
- Additional Web Services (w/ OP)
  - Metadata Service
  - Thematic mapping attribute data generalization
  - More options for geocoding
  - Faster/Simpler Base Map Service
  - Vector Property Map data look up
  - Data feedback
- GIS added to 3 more agency web sites



## Systems Team

- Improve database capacity/stability
- Smooth transition to ArcGIS 9.2
- Establish ArcSDE replication with at least 2 agencies
- Improve development and staging environments and development workflow.
- Improve MAR Redundancy



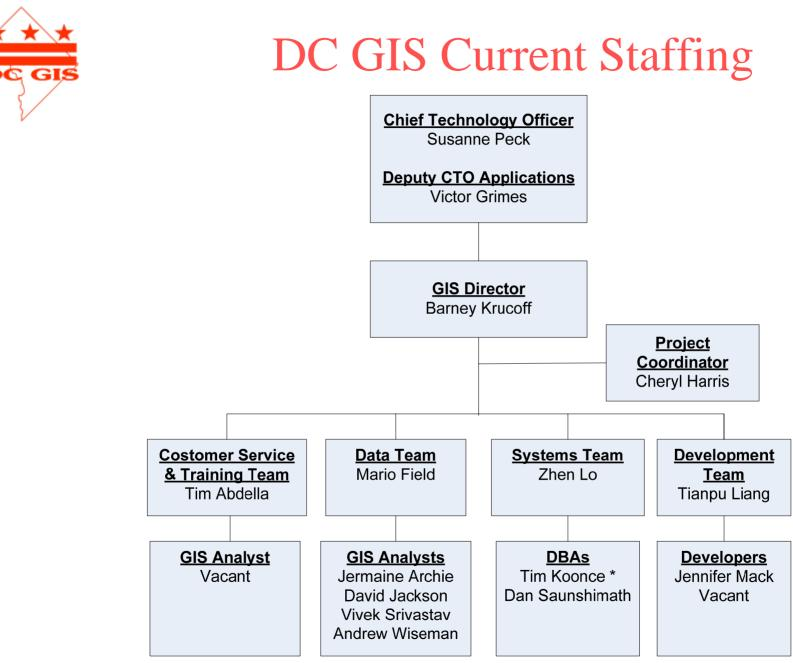
### Data Team

- Publish the Vector Property Map
- Develop and Publish 3D data
- Improve cooperation with USPS and Census on addressing
- DCRA assume Dailey Master Address Repository Maintenance
- DCRA and OTR establish Vector Property Map Maintenance
- Improve Demographic and Business Data
- Add 24 new agency contributed layers



## **Customer Service & Training Team**

- Add two new courses
  - Working with addresses
  - GIS for Emergency Management
- Train 400 DC Employees
- Formalize tier 2 GIS help desk functions



\* Shared with DC STAT / Cap Stat



### DC GIS FY 2007 Budget

Executive Tasks/Milestone Title	Approved Costs for 2007				
(Indent for multi-level tasks)	Preencumbered/ Encumbered	New Funds	Total for this PIF		
Full Time Employees					
Operating	352,009.00		352,009.00		
Capital	494,712.00		494,712.00		
Contractors					
Staff Augmentation	377,760.00	817,240.00	1,195,000.00		
<u>Data</u>					
Satellite		20,000.00	20,000.00		
3D		50,000.00	50,000.00		
Oblique Imagery		25,000.00	25,000.00		
Regional		15,000.00	15,000.00		
Routing		10,000.00	10,000.00		
Business		75,000.00	75,000.00		
Hardware					
Other Hardware		10,000.00	10,000.00		
Hardware Maintenance		10,000.00	10,000.00		
Hardware Blade Servers		28,000.00	28,000.00		
<u>Software</u>			-		
ESRI Software Maintenance		200,000.00	200,000.00		
Oracle		40,000.00	40,000.00		
Other Software		40,000.00	40,000.00		
Citrix		30,000.00	30,000.00		
TOTAL	1,224,481.00	1,370,240.00	2,594,721.00		



### 3D Data

- Cyber City
  - Providing Data for sharing Stereo Pairs
  - Multipatch Shapefiles
  - Multipatch textured PGDB
  - Applying Mobile video images to buildings
  - TerrainView software
- Earth Data
  - Provided access to city wide data for one year
  - Multipatch PGDB feature classes

### Demonstration



### DC GIS Systems Report

Zhen Lo Systems Lead



### Data Access

- "IntraDB", the old central ArcSDE Database is being replaced by "DCGISCentral"
- "IntraDB" will be turned off on December 31.
- If you use Citrix, this will effect old map documents.
- If you use ArcIMS, contact Zhen (202-727-1828) for direct connect information.
- If you connect directly to <u>IntraDB</u> with ArcGIS desktop, pay attention to the following slides:



# How to update ArcSDE connections in a map document

- Uses the DCGIS ArcSDE connection
  - dcgis\_user/dcgisuser
  - intragis\_dcatlas/iatlas4all
- Server side processing
- Disconnects after 60 minutes of inactivity

Spatial Database	Connection Properties	? 🔀
Server:	dcgiscentral.in.dc.gov	
Service:	5151	
Database:		
	(If supported by your DBMS)	
Account		
User Name:	dcgis_user	
Password:	******	
	Save Name/Password	Test Connection
Version		
🔽 Save Version		
sde.DEFAULT		Change
	OK	Cancel

http://www.dcgis.in.dc.gov/dcgis/cwp/view.asp?A=1283&Q=504234



License Manager

- Current Central License Manager
  - Intradb.in.dc.gov; intradb; 10.2.11.14
  - 27005@intradb; 27004@intradb
- New License Managers (redundant)
  - Gislicense1.in.dc.gov; 10.1.11.121
  - Gislicense2.in.dc.gov; 10.2.11.21
  - 27004@gislicense1.in.dc.gov

dcgis.in.dc.gov  $\rightarrow$  Tools for Application Developers  $\rightarrow$  Connections to DC GIS



### License (con't)

- 8 ArcInfo
- 9 ArcEditors
- 50 ArcView
- Extensions
  - 10 3D Analyst
  - 10 Spatial Analyst
  - 5 Data Interoperability
  - 2 Network Analyst
  - 2 Publisher
  - 1 Geostatistical Analyst
  - 1 Tracking Analyst



### DC GIS Data Report

Mario Field Dr. Data



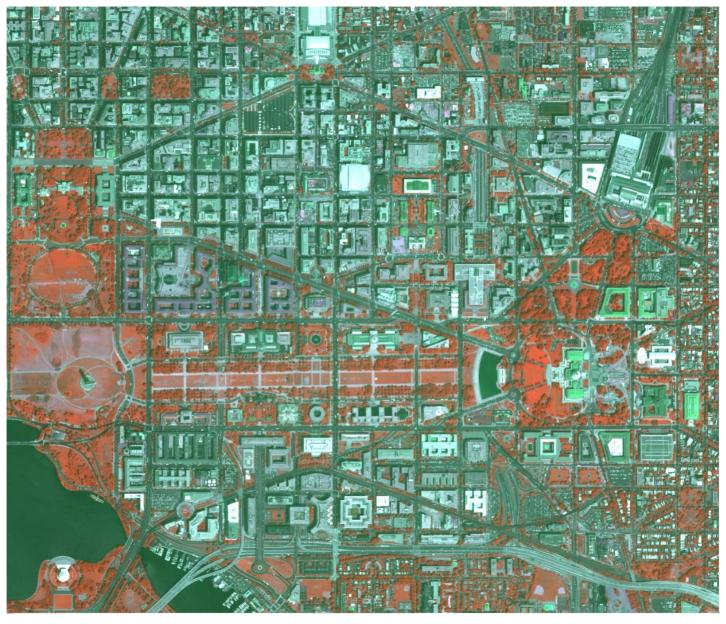
### **Updated DC GIS Data**

- Address Point
- Address Alias
- Building Generalized
- Bus Stop
- Bus Line
- CAMA
- Hospital
- Library
- Metro Station
- Neighborhood Investment Fund
- Police Station
- Planned Unit Development

- Post Office
- Public School Ground
- Road Generalized
- Satellite IR 09/07/06
- Shipstead-Luce
- Shipstead-Luce Review
- Sidewalk Generalized
- Snapbase
- Street Centerline
- Street Segment
- Wooded Area Generalized
- Zoning



### Satellite IR





### **Current DC GIS Data Update**

- Address Point
- Census Block 2000
- Census Tract 2000
- Impervious Surface
- Metro Station Canopy
- Overlay Zoning
- Owner Point
- Places of Worship
- Public School
- Sale Point
- Transportation Analysis Zone
  - December 2006 publication



### DC GIS Training Report

### Tim Abdella GeoSpatial Education Director



**CWD** Course Report

### \* New classes for FY '07

T	ne Courses: (In suggested order of completion)	Numbe	r Days
•	Overview of DC GIS Services and Applications	#232	1
•	Introduction to DC GIS using ArcGIS 1	#230	3
•	Working with address & point based data *	#233	1
•	GIS for ESF (Emergency Service Functions) *	#234	2
•	GIS for Professional Analysts	#235	2

Schedule for classes set through January, rest of schedule is pending CWD approval.





### Schedule of Classes

Course Title	Course Number	2006	2007
Overview of DC GIS services and applications	232	October 11 November 8 December 5	January 4
Introduction to DC GIS using ArcGIS I	230	October 18-20 November 28-30 December 12-14	January 17-19
Working with address & point based data	233	October 24 December 7	January 24
GIS for ESF (Emergency Service Functions)	234		January 31
GIS for Professional Analysts	235	November 1-2 December 20-21	TBD

### http://www.dcgis.in.dc.gov/dcgis/cwp/view.asp?a=1283&q=503576



**CWD** Registration

### **Course Registration:**

- Select Classes
- Get Supervisor Approval
- Complete the Training Form
- E-mail to Training Coordinator for his/her review and signature
- Confirmation of enrollment in the course will be emailed to you
- Notify CWD if you can not attend within 3 days of the class
- For more information about CWD, call (202) 727-1523
- All Information is on dcgis.in.dc.gov  $\rightarrow$  Training Website

http://www.dcop.in.dc.gov

Click on:

**Training and Development** 





### **Documentation Updates**

- Many Items added to DC GIS website
  - Master Address Repository (MAR) page
  - Tools for Application Developers updated
  - NEW Connect to DC GIS page
  - NEW Sample Web Services implementations page
- User guide updates
  - Getting started with ArcGIS in Citrix updated: 11/13/2006
  - Master Address Repository (MAR) Geocoder updated: 11/13/2006
- Updated downloads
  - ArcGIS map templates for DCGISCENTRAL (.mxt format) updated: 11/06/2006
  - ArcGIS layer files for DCGISCENTRAL (.lyr format) updated: 11/17/2006
  - Standalone MAR Batch Geocoder Installer (.exe format) updated: 11/13/2006



## Updates to DC GIS Toolbar



- Buttons re-order to support user workflow
- Additional functionality:
  - Load "Base Map" button
  - Gazetteer tool
  - MAR Batch Geocoder
- Future technology "Buffer tool"

### Demonstration



Thank you

### Next DC GIS Steering Committee Meeting:

Thursday, March 8, 2007 at 1:00 p.m. Conference Room TBD 441 4th Street NW

## NeighborhoodInfo DC

A Joint Project of The Urban Institute & Washington, DC LISC

www.NeighborhoodInfoDC.org

## What is NeighborhoodInfo DC?

- A partnership of the Urban Institute and Washington, DC LISC
- Goal is to *democratize data* as a tool in civic engagement
  - Provide community-based organizations and residents with local data and analysis they can use to improve the quality of life in their neighborhoods
- Member of the National Neighborhood Indicators Partnership (www.urban.org/nnip)

## **Geography Matters**

Linking people information with place information

Census

Tracts

78.07

78.08

99.03

ANC's

78.06

78.09

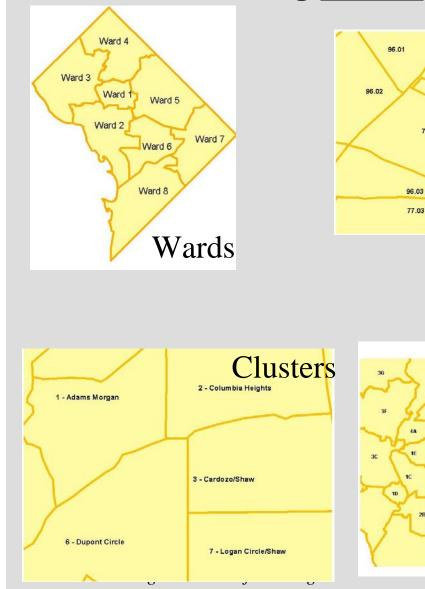
78.04

99.04

99.06

78.03

1A



- Property
- Demographics
- Economics
- Health
- Education
- Organizations
- Assets
- Public safety

### National Data Sources

- U.S. Census (population & housing)
- American Community Survey
- Current Population Survey
- Home Mortgage Disclosure Act (mortgage lending activity)
- FDIC (locations of bank branches)
- IRS (tax filing, locations of electronic return providers)

### Local Data Sources

- State Center for Health Statistics (births & deaths)
- MPD (crimes, arrests, 911 calls)
- Dept. of Human Services (TANF & Food Stamp cases)
- OCTO (GIS coverages, real property parcels & sales)
- DCPS & Charter Schools (student performance)
- Board of Elections & Ethics (voter turnout)

## **Standard Products**

- Discussion briefs
- Housing in the Nation's Capital (annual)
- D.C. Housing Monitor (quarterly)
- KIDS COUNT (annual)
- Web site: www.NeighborhoodInfoDC.org

### Web Site: Home Page

🚰 NeighborhoodInfo DC: A Partnership of the Urban Institute and the Washington DC Local Initiativ - Microsoft Internet Explorer

File Edit	View Favorites	Tools Help					
🕀 Back 👻	🔶 🖄 🙆 🗧	} 🛛 🏹 Search	😹 Favorites	🛞 Media 🥳 🛃 🍎			
Address 🙆	Address 🗃 http://www.neighborhoodinfodc.org/index.html						
	NeighborhoodInfo						
Home	About Us	Neighbort	nood Profiles	Resource Center	Ask a Question		

#### NeighborhoodInfo DC

A Partnership of the Urban Institute and the Washington DC Local Initiatives Support Corporation (LISC)

**NeighborhoodInfo DC** works to support community organizations, neighborhood leadership and residents and government as they work to improve the quality of life for people throughout the District of Columbia.

On this web site, you'll find data on D.C. neighborhoods population, race and ethnicity, income, poverty, employment, education, public assistance, single-parent families, low weight and teen births, income, housing, crime and more.

Here are the geographic areas for which we provide data on this web site:

Wards, clusters, PSAs, Census tracts, ANCs, and comparison tables.

#### What's New

Click on the following links for the latest policy publications.

<u>Housing in the Nation's Capital 2006</u> (external link) A new annual report by the Urban Institute analyzes housing conditions and trends in Washington, D.C. and its suburbs. This year's report focuses on the connection between **housing** and schools.

<u>District of Columbia Housing Monitor</u> A new quarterly report by NeighborhoodInfo DC tracking housing conditions in Washington, D.C. Latest issue: Fall 2006.

#### Resource Center

Enter our <u>Resource Center</u> for publications and other resources about policy topics such as housing, education and youth development, and ex-prisoner reentry.

### Web Site: Select Cluster

Washington DC Neighborhood Clusters



www.NeighborhoodInfoDC.org

### Web Site: Neighborhood Profile

	Neighl	borhoodlnf	$\sim$					
Home	About Us	Neighborhood Profiles	Resource Center	Ask a Question				
DC Ne	ighborho	od Cluster Profil	e					
Population		Income Conditions	E					
Population	by Race/Ethnicity	Housing Condition	ŝ					
Family Risk	Factors	Housing Market (S	ingle-Family Homes)					
Isolation Indicators Mortgage Lending (Home Purchase Loans)								
Child Well-	eing Indicators	Reported Crimes ()	oer 1,000 pop.)					
Chuc	tor 2							

### **Cluster 3**

#### Ward 1 / Howard University, Ledroit Park, Cardozo/Shaw

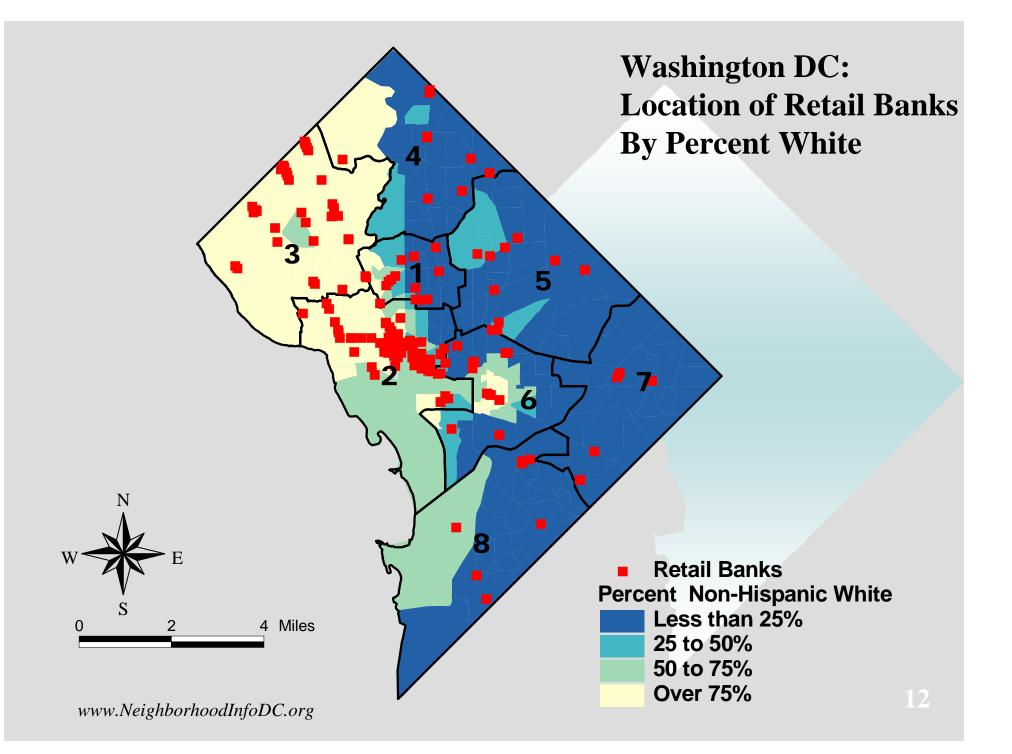
	All C	Clusters in D.C.		
	This Cluster	Average	Low	High
Population				
Population, 1980	11,335	16,016	3,506	44,081
Population, 1990	10,925	15,169	1,341	45,728
Population, 2000	10,128	14,456	2,374	46,779
% change population, 1980-1990	-3.6	-5.3	-62	23
% change population, 1990-2000	-7.3	-4.7	-20	77
% children, 1980	18	22	1.8	43

### **Technical Assistance**

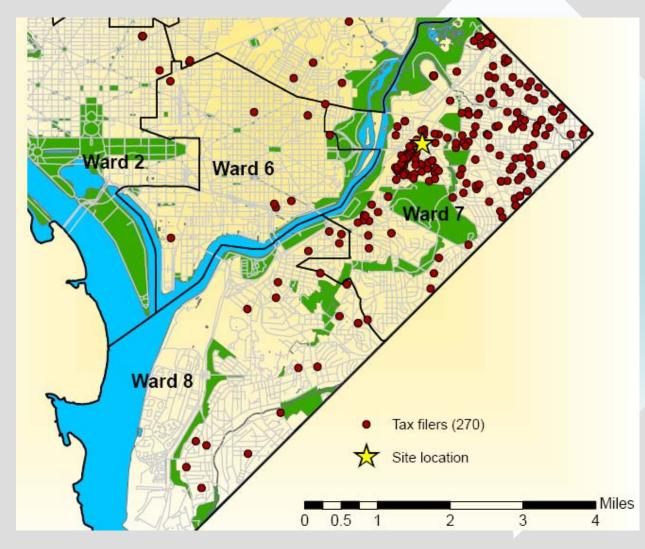
- Up to one hour of TA for community groups
  - "Ask a question" request form on web site
- Typical requests are for data to be used for:
  - Program development and planning
  - Grant writing and fundraising
  - Newspaper stories
  - Policy research
  - Advocacy and organizing
- Data training

### **Custom Products**

- Analysis of Impediments to Fair Housing (DC Dept. of Housing and Community Development)
- Protective service sector labor market analysis (Wider Opportunities for Women)
- Data on women-headed families (Washington Area Women's Foundation)
- Analysis of tax season results (DC CASH Campaign)



### Custom Products: DC CASH



### Future Plans

- Interactive Mapping Web Site
  - Based on DataPlace technology ("cobrand")
  - Combines national and local data
  - Includes local geographies
  - Prototype for future cobranded DataPlace sites in other communities

### DataPlace

HOME ► AREA OVERVIEW	MAPS DATA+CHARTS	RANKINGS	SCATTERPLOTS		Login	Register	Help
	Search Locations	Washington, D(					
Area Overview							save
Kensington 295 B	Washington, DC Washington, D.C. is the capita	I of the United Sta	tes of America. The	What Next?			
Somerset Hyattsville Cheverly	population of the District of Co 572,059.	olumbia, as of the :	2000 Census, is	<ul> <li>Compare Washington with other Places in Washingt</li> <li>See a map of Washington, then add data</li> </ul>	on DC		
* Washington			<ul> <li>See a scatterplot of Census Tracts within Washington</li> </ul>				
Alexandria 5 Upp				<ul> <li>Review summary data from the topics below</li> </ul>			

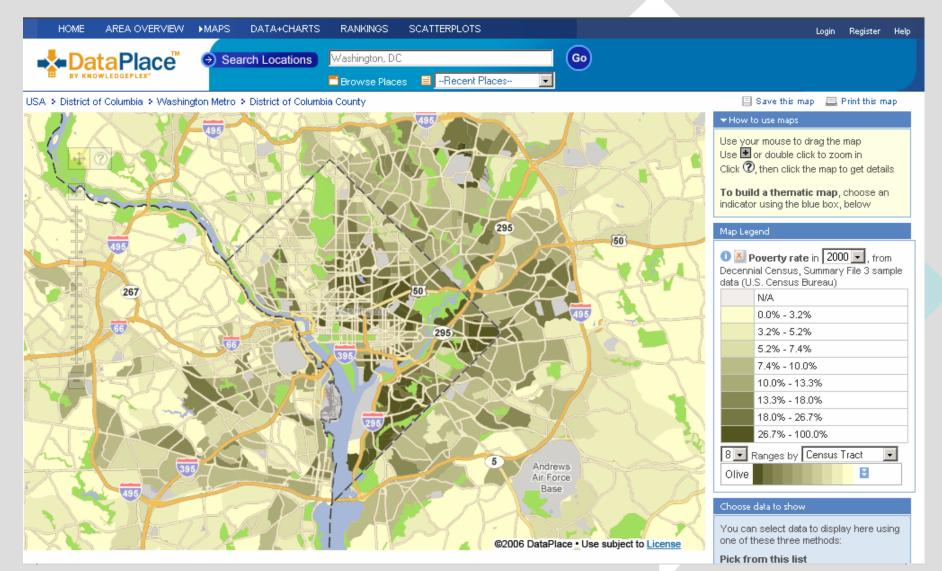
Enter locations in the Search box to make comparisons

#### Topics

T

Overview	Social / Demographic	Income / Employment	Housing	Mortgage Lending	Federal Expenditures	✓ Washington, DC
Population, tot	tal and by age		Washir	ngton, DC vs. Places in [	USA - Chart all	
🕕 Total popula	tion (2000)			572,059	Chart   Rankings	The Destances of
<ol> <li>Projected po</li> </ol>	opulation (2030)			N/A	Chart   Rankings	
<ol> <li>Population d</li> </ol>	ensity (people per square mile)	(2000)		9,316.471	Chart   Rankings	
<ol> <li>Pct. populati</li> </ol>	on under 18 years old (2000)			20% 🔒	Chart   Rankings	
🕕 Pct. populati	on 65 years old and over (2000	))		12.3%	Chart   Rankings	▼Data Sources
<ol> <li>Housing unit</li> </ol>	t estimates (2005)			N/A	Chart   Rankings	Decennial Census, Summary File 3 sample data (U.S. Census Bureau)
<ol> <li>Population e</li> </ol>	stimates (2005)			550,521	Chart   Rankings	Comprehensive Housing Affordability
Population by	race/ethnicity (2000 def.)				Chart all	Strategy special tabulation (U.S. Census Bureau)
🕕 Pct. non-His	panic White alone population (2	:000)		27.7%	Chart   Rankings	
0 Pct. non-His	panic Black/African American a	alone population (2000)		59.4%	Chart   Rankings	Individual Tax Return Summary Data (Internal Revenue Service)

### DataPlace



www.NeighborhoodInfoDC.org

### **Contact Information**

Peter TatianJennifer Comey202-261-5588202-261-5760ptatian@ui.urban.orgjcomey@ui.urban.org

Visit www.NeighborhoodInfoDC.org to:

- Get online data
- Make a technical assistance request
- Sign up for e-newsletter